





Integrated Drought Management Programme
in Central and Eastern Europe

Sabina Bokal, GWP CEE IDMP ACMC meeting; 24 August 2019



IDMP CEE since 2013



- Improve drought monitoring / early warning system
- Unification of drought risk and impact assessments
- Built capacities to monitor, forecast, evaluate and respond, use/communicate
- Integrate drought resilience into decision-making processes

DriDanube - Drought Risk in the Danube Region 22 partners from 10 Danube countries January 2017 – September 2019 More information on: www.interreg-danube.eu/dridanube



FramWat - Framework for improving water balance and nutrient mitigation by applying small water retention measures

11 partners from 6 CEE countries

July 2017 – July 2020

More information on: www.interreg-central.eu/FramWat










www.droughtwatch.eu

- Online tool for more accurate and efficient drought monitoring and early warning for the Danube region
- A set of Earth Observation data, processed into ready-to-use drought information available to general public online







Prought Worter

Drought Watch – What is?

Online tutorial

PLANS:

- Futher development (integration of national monitoring; include other countries,)
- Sustainability (DriDanube project finish in September 2019; DMCSEE)







National Reporting Networks for agriculture sector

- more than 1000 reporters (farmers, agriculture and forestry experts) across 10 Danube countries reporting impacts on weekly basis
- drought impact maps are a weekly operational product in Drought Watch



Future focus: How to enlarge the network and make it sustainable?









Drought risk maps

- a unified drought risk assessment comparable among countries of the Danube region
- integrated into Drought Watch

Historical drought impacts collection (1981 – 2016) in Danube Region

repository of drought event impacts (article) across the Danube catchment countries between 1981 and 2016

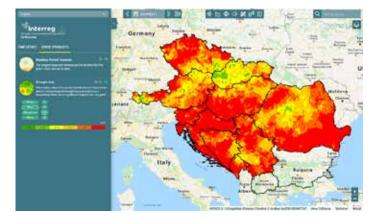


European Drought Impact Inventory



Drought Risk climatology Expected length of longest rainless period during vegetation

season having a 5 year return period.



Drought Risk yield loss

Colour-code drought risk map for estimated maize yield loss upon 20 % drought probability level.

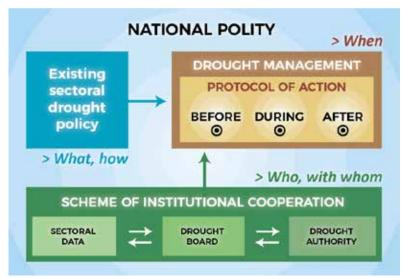


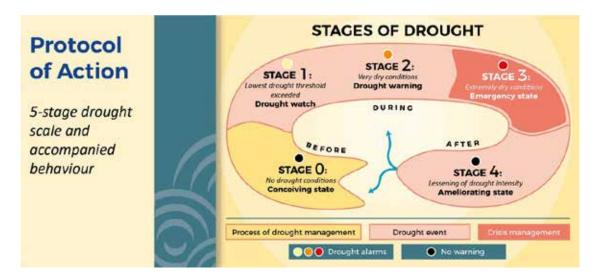




Drought Strategy for Danube Region

- a framework for improved drought management in the Danube region
- Optimal Drought Management Model organizes already existing legislation and institutions in an optimal way of cooperating and reacting at different stages of drought development
- compiled together with stakeholders at 30 national seminars and trainings and 2 international conferences





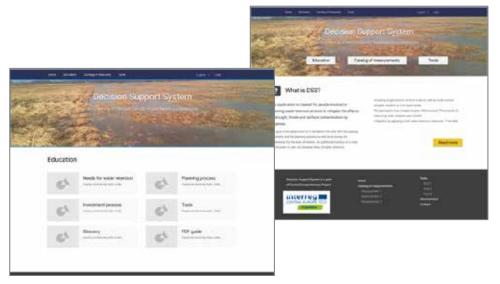




- FroGIS (LINK) Online tool for identifying most precise location of Natural (Small) Water Retention Measures (technical and non-technical) in a river basin
- Developing methodology for assessment of the effectiveness of the system of the measures in the river basin
- Guidelines for connection with implementation of the 2nd RBMP and planning of the 3rd RBMP
- Decision-Support System for N(S)WRM Planning
- National consultations, trainings, 2 regional round tables with policy level on NWRM



FroGIS v.0.9.7-debug	CALADAMO TRAMMAT METHODOLOGY MANUAL EXAMPLE DATA CHAMICSON LOSS			
INPUT VALORIZATION COALS	CORRELATION MATRIX	S) FINAL REPORT		
> MECATOR VALUES				
▼ SPROPL PLANNING UNITS				
and				
Conform border Browner. No the selected				
➤ GOALS AND NOICATORS				
> DATA INPUT				
Maricartoris contribution warnix				
➤ CONVERSION AND FINAL ASSPRESATION METICO				
➤ GOAL VALORIZATION RESULT				





DANUBE DROUGHT CONFERENCE;

7-8 May 2019 in Vienna, Austria



Outcomes

- Jointly IDMP CEE, DMCSEE, DriDanube partners
- 93 participants from 49 organizations
- Discussed the work of the partners in the last couple of years and charting the way forward for the region









evaluable to general public at www.droughtwatch.eu the field in current time for us and for the further who is suffering today. Drought Watch is a great too! that enoble us to be informed about actual drought alteation in near real time. For future better insurance insurance compones need the daily satellite data which are high resolution, measured instead of extrapolated and that the tool to access data it user-friendly." Johann Fank, Die

impact reports processed into ready to use drought information

Osterneichische Hogelversicherung



ground it essential for timely responses and introducing drought. Discughts, and their impacts are

valuable additional information that comprehents the satellite and modelled monitoring data available on Drought Watch.

Such metwork then has a strong spice" Morriss Stittovil

gaps in preparing for drought risk. But managing rought in an integrated way requires collaboration

indestanding and awareness about those different impacts is the first step for fluitful coordination and achieving potential

"If we are taking about drought impacts and water supply we need to talk about solving the problem with water losses in the systems for which long strategic plan needs to be in place." Water King, WING

"More and more intense droughts will restructure the distribution of the species, and also collapses of local systems can happyin." Peter Kainer, WWF Mungary

nitigation measures in time. Declarube project started with the - Broquency and -magnitude across the Danuble region. Their providing regular feedback on drought impacts from the field. The weakest DriDanubs project helped to harmonize the drought Data collection is also a learning process for farmers who witness. His calculation for the agricultural sector and obtain insights into

Be prepared. Know the risks. Take action.



Others highlights 2018-2019



- Consultations on the Principles on Investments and Financing for Water-related Disaster Risk Reduction; 9 October 2018 in Bucharest, Romania
- Drought to become Significant Water Management Issues (SWMI) for the Danube River Basin
- Support to UNCCD Drought Initiative in Serbia and Moldova
- EUSDR PA5 (Environmental Risks) and GWP CEE signed a Memorandum of Understanding
- Final video and leaflet of the DriDanube project

Water Scarcity and Droughts in the (D)RBMP(s) (2)



- Role of water scarcity and drought is expected to become more relevant and one of the major challenges in river basin
- Increased knowledge base thanks to projects such as DriDanube: better access to information, guidelines and services on drought monitoring, prediction and early warning; drought impacts and links with the hazard; drought risk assessment, risk reduction and drought response; and policy and planning for drought preparedness and mitigation across
- Ongoing discussion in the frame of SWMI report 2019
 - Cross-cutting and inter-sectoral SWMI? Does a basin-wide SWMI need to be a SWMI in all Danube countries?



Drought - Be prepared. Know the risks. Take action.



ONGOING WORK



Review of the policy instruments and their potential to contribute to EU droughts and water scarcity policies

- working together with EU Strategy for Danube Region (PA5 Environmental risks)
- Final analysis ready by October 2019
- Discussions with EUSDR about the shape of the document and next steps

Stretegy/policy	drafty heaverteen naturest	Ortano for justification how relected policy support drought monogenent not mechanical (i, generally administ) (i); support actions (r)				
		overlang block produce	Characterists Characterists	interests process are moved in Crimin Darge moving shapes programme and solimon	CONTROL TRANSPORT OF THE PROPERTY OF THE PROPE	The second law of the second l
		Agriculture &	Forestry			
Common Agricultural Policy (CAP)	1.0			+		+/0
FEGULATION (CL) in 1208, (2013) an exposed for sured development by the Europe on Agricultural functor functions are SARVIII	Burst Development Fragrammes partitioned by MS			+		
REQUEST CREATER A LICENSES OF the transcent, that appropriate and monthly long of the contempor agricultural parties	III) are responsible for the implementation and private some of eligenments between	*	150	0	1.5	+
(Count On (N)) to (207, 201) amplituding rules to disert payments to farment under ouggest schemes with virte farments of the common agroupts pages.	IIII are respective for the imprementation and primary control of payments to be mere	85	020	*	140	*
NEXALITOR (BUT WE 130K 2013 exceptioning a summar or generation of the machine or agricultural conducts	IN are responsible for the implementation and primary control of payments to formers				. 34	0
Communication on the Surgeon Proposition Fartness on Agricultural Productions and Surgeonalistics - SP	ange titanatunda 80 pogrammas antinom 2000	0	n	0	0	0
to agriculture and crimate thange funguesn Fair Iament reconstion of 5 May 2005 on Full agriculture and climate change (2006/2007 Inchis			36		٠	
	Energy 0	nelucing Hydro	power generatio	e)		
Removable energy it restrue 2004/78/80 (presenced by 2018/2001/91)	Sational Sensusble freely Action Plan	0	(*)		0	0
Energy Efficiency Directive 3013/27/00 jamensled by 2018/2002/00	National Energy Efficiency Action Film	2	1 8485 1 8485		۰	- 13
Regulation (EUX 2018/1999 on the governance of the Energy Linion and Dilmana Action	inceprated National Chargy and Climate Flans.	0	1.000			
		Indust	W/6			
Communication (20) to 601 from the	Action Plan (Hitlating Arrest)			0		
	The second secon	Transp	ort	- 1	50000	100
Regulation (BJ) 3018/3028 of the busposes. Directive 2006/30 of the European Farnament and of the Council of 28 April 2018 arrenting						- 50



ONGOING WORK



Media-Experts exchange: How to communicate drought?

- to bridge the communication gap between water professionals and media
- for journalists to improve understanding of drought
- for water professionals to improve communication skills



Training Workshop to bring together water and media (PR) professionals to improve ways of communicating drought to the public

Contents

Conte	ents MAN	UAL
	MAIN	
1	An introduction to drought	1
2	What we need to know about drought	2
2.1	What does 'drought' mean?	2
2.2	Lots of different droughts	3
2.3	When is a 'drought' not a 'drought'	6
2.4	Drought impacts	6
3	Coping with drought	7
3.1	Crisis management	7
3.2	Risk management	8
3.3	From crisis to risk management	9
4	Drought management: making plans	9
4.1	The '10 steps'	10
4.2	The 'three pillars'	11
4.3	Drought management in CEE	13
4.4	Is drought management synonymous with long-term dev	elopment?
5	Managing drought – case studies	15
5.1	South Africa	15
5.2	United Kingdom of Great Britain	17
6	Communicating drought: case studies	19
6.1	Media changes water-use behaviour in California	20
6.2	Media influence water use in New Mexico and Arizona	21
6.3	Why some droughts get more coverage	21
7	Communicating drought: principles and pr	actices
8	References	24







- Bulgaria, Moldova, Ukraine; North Macedonia, Greece; Armenia, Georgia; Baltic & Poland?)
- Integration of national monitoring systems
- to add Hydrological drought
- to achieve harmonization of stages of drought (based on different national indices); connection with FU MeteoAlarm
- link with potential UNCCD Drought initiative regional training on drought index and drought toolbox
- Continues cooperation with: DMCSEE, ICPDR, EUSDR, Sava Comission, etc.
- Continues support to countries in preparation of the drought management plans
- Connection with activities planned under IDMP (regional programmes) Commission for Agrometeorology (CAgM)









Thank you for your attention

www.gwp.org/GWP-CEE/IDMPCEE www.gwp.org/GWP-CEE

sabina.bokal@gwpcee.org